## Quinobequin Road Sidewalk

August 1, 2020

Chris Pitts

John Mordes




## Quinobequin Sidewalk Safety Proposal

- Concept
  - A sidewalk running the length of the Road is the best way to improve pedestrian safety
  - A doable and overdue solution to a longstanding problem
  - Could be integrated with a bicycle path
  - No dependence on experimentation with the Road itself
- Purpose of this presentation
  - Documentation that most of such a sidewalk already exists and is used
    - The road was walked from Varick Road to Route 9
  - Identification of areas that need special attention

## Looking South from Varick Road






#### Between Cobb Place and Dhwinda Road



## The 3-Way Intersection at Pontiac Road Sidewalks but No Crosswalks



## Continuing South Towards Irwin Road




#### Wetland Overgrowth Just South of Irwin Road Forces Pedestrians on to the Road





## Landscaping Moves Pedestrians on to the Road 403 Quinobequin



## Near Annawam Road The Sidewalk Path Shows Evidence of Use



#### Partial Sidewalk at Gould Road



### Start of a Long Stretch of Existing Sidewalk Larkspur to Radcliff Road



## Sidewalk with Retaining Wall Looking towards Radcliff Road



### Looking from Radcliff towards Route 9



### The Most Dangerous Pedestrian Stretch The Artificial Pond between Radcliff and Rt. 9




#### Even Here: Room for a Sidewalk



#### Past the Pond the Sidewalk Resumes



#### Between the Pond and Route 9



# Well-Used Sidewalk with Retaining Wall Approaching Route 9



### Sidewalk with Retaining Wall but Not Passable Near Route 9



#### A Passable Sidewalk from Here to Route 9



## Stairs that Once Led from the Sidewalk to a Front Door



